West Seattle and Ballard Link Extensions

M2023-18: Preferred alternative for Ballard Link Extension

Board Meeting 03/23/23



Why we're here today

Motion No. M2023-18

A motion of the Board of the Central Puget Sound Regional Transit Authority to confirm or modify the preferred alternative light rail route and station locations for the Ballard Link Extension, for evaluation in the Final Environmental Impact Statement along with other alternatives.



Cost and schedule risks



Cost Risks

- Potential for additional costs associated with alternatives that cost more than anticipated in current financial plan.
- Potential for additional costs associated with permitting requirements.
- Potential impacts from higher real estate and construction costs.
- Potential that design or construction challenges could emerge as work progresses.

Schedule Risks

- Delays in identifying preferred alternatives and potential additional environmental process requirements.
- Potential permitting challenges and other necessary coordination/approvals associated with water crossings.
- Potential schedule risks associated with real estate acquisition process.
- Potential risk in processing reviews/approvals with permitting authorities in a timely manner.



Comparative estimates

- To *inform comparison* of further study concepts and end-to-end scenarios
- Consistent methodology to Draft EIS (2019\$), based on limited design
- Project budget established during realignment: \$12.2 billion



Schedule implications

Environmental phase:

 Additional environmental review is likely under any end-to-end scenario (~1 yr on top of already-incurred 10-month further studies delay)

Design phase:

 Scenarios including South Lake Union mix-and-match and CID 4th Shallow(er) will require additional time for coordination with third parties

Construction phase:

- Scenarios including CID 4th Shallow(er) will require additional time for construction (~2 yrs) due to 4th Ave viaduct reconstruction, traffic detour phasing, etc.
- Potential risk of additional delay for CID 4th Shallow(er) due to poor ground conditions, deep Midtown station, proximity to BNSF and existing downtown transit tunnel, phasing of Link closures



Board process

- Jan 26, Board: Further Studies results overview
- Jan 26 Feb 17: Gather additional community feedback
- Feb 9, SEC: Further Studies results deeper dive
- Feb 23, Board: Community feedback summary
- Mar 9, SEC: Recommendation to Board
- Mar 23, Board: Board identifies preferred alternative for Ballard Link Extension



Responses to items requested at February board meeting

Proposal: Union Station Activation and Jackson Hub

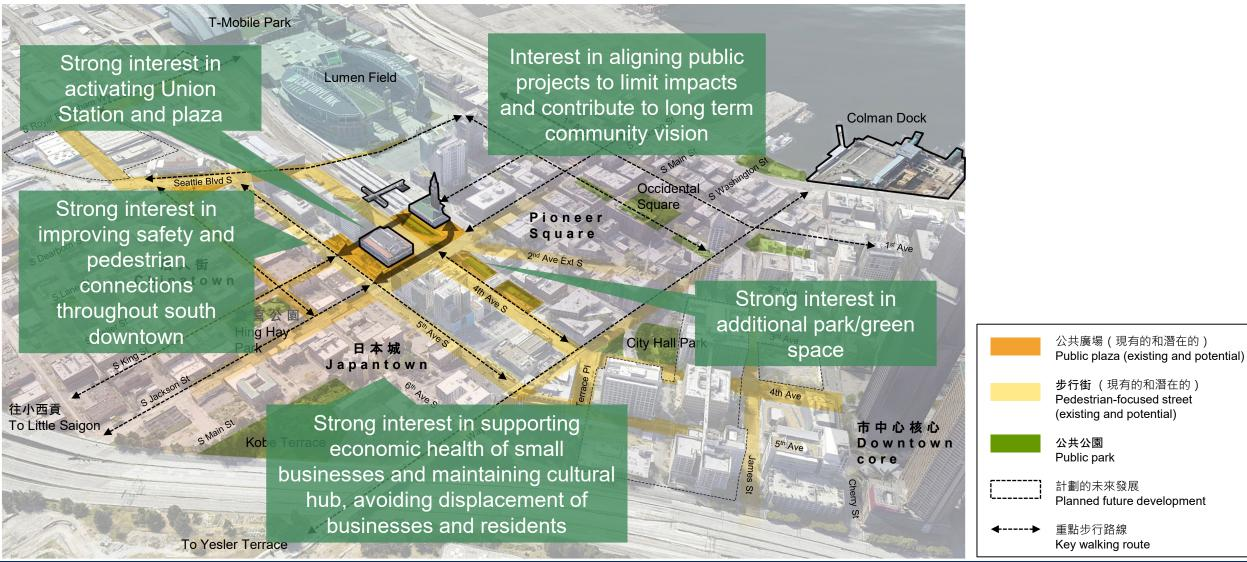
Context

- Preliminary concepts informed by past planning studies, recent community input and interagency RET workshops
- Further design, engineering and community engagement required
- Relies on partnerships with City of Seattle, King County and potentially others and would require additional funding



Community feedback themes

10





Activation of Union Station and surrounding plazas

- Clean up existing plaza and open-up signal sightlines; update paving, landscaping and public art; enhance lighting; revise entry canopies to offer clearer access to existing light rail station and improve sense of safety
 - Activate Union Station and surrounding plaza with spaces for a range of active and passive uses, such as community gathering, food kiosks, performances, retail, information booths and more

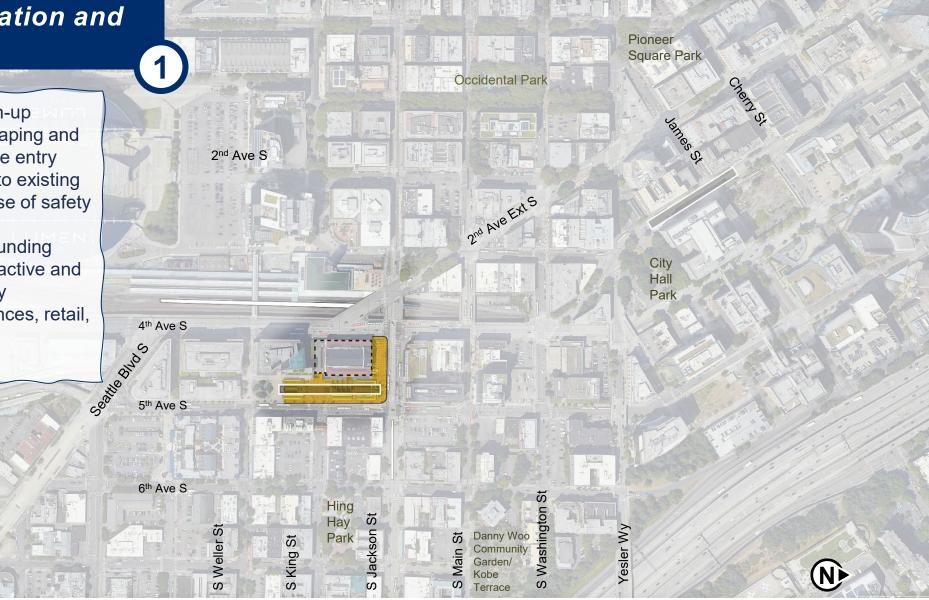
Royal Brougham Wy

S

6th Ave S

•

11









Improvements and TOD opportunities at new stations

- Equitable TOD and partnership
- Entrance north of Seattle Blvd

Royal Brougham Wy

S

13

- Street improvements and new public space north of Seattle Blvd
- Pedestrian bridge over BNSF and new Sounder entrance at Seattle Blvd

6th Ave S

 Equitable TOD and KC Civic Campus Master Plan partnership
 Reconfigured and additional

Cherny St

Pioneer Square Park

Occidental Park

210 AVE EXTS

S

Wash

S

Ye

Danny Woo

Community

Garden/

Terrace

Kobe

5

Main

S

 Reconfigured and additional entrances at interchange hub
 Park, street, and public realm improvements

Preliminary concepts informed by past planning studies and recent community input. Further design, engineering and community engagement required. Relies on partnerships with City of Seattle, King County and potentially others and would require additional funding.

Weller S

S

Hing

Hay

Park

King St

S

St

lackson

S

3

4th Ave S

5th Ave S

6th Ave S

5

2nd Ave S







Potential next steps


- Regardless of the location of the CID station, south downtown would benefit from Union Station activation and Jackson Hub improvements.
- Building upon the recent further studies effort and past community and agency planning efforts, the Sound Transit staff could work with the City of Seattle, King County and other potential partners, and through engagement with community, to clarify the potential scope and schedule of such improvements as well as funding and partnership opportunities.
- Staff would report back to the Board on the above in advance of Board selection of the project to be built.



Construction mitigation approach at Denny station

Sewer on Westlake Avenue

- Sewer relocation approach has been refined
- Sewer can be replaced and maintained within Westlake Avenue right of way throughout construction
- No utility relocation to other corridors



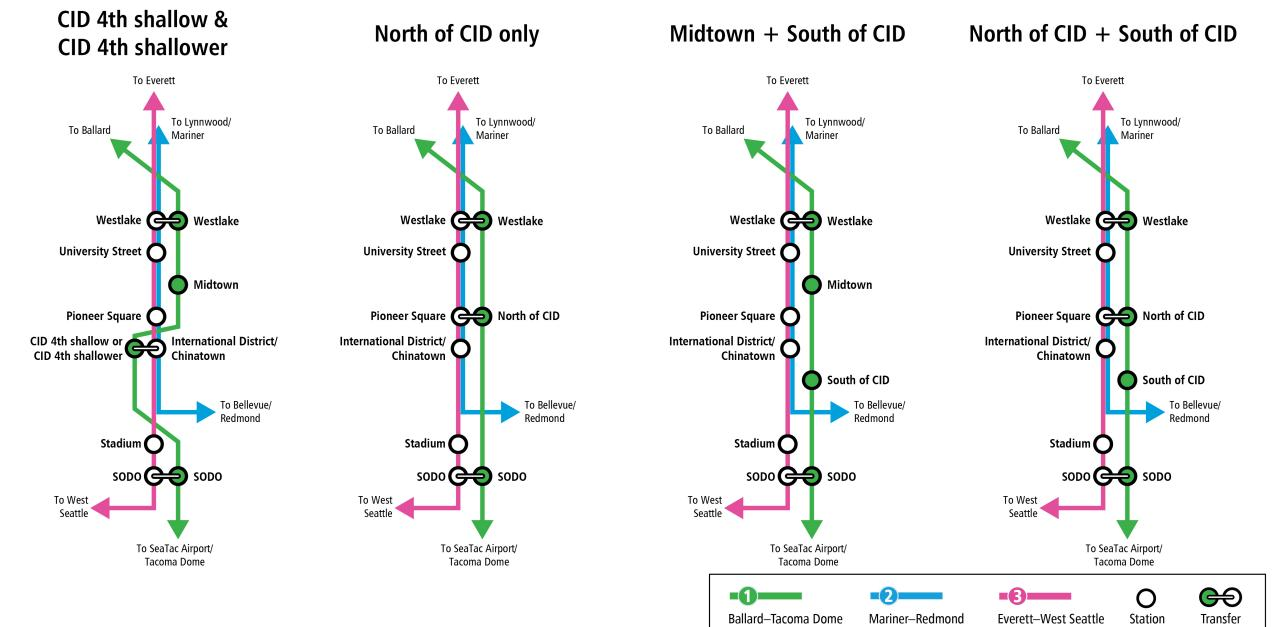


Potential construction refinement concept

- Goals:
 - Reduce construction staging footprint in public ROW
 - Maintain traffic on Westlake Avenue during construction
- Refinement concept:
 - Shift station location north of Denny Way
 - Increase off-street construction staging area to facilitate use of temporary decking to maintain traffic

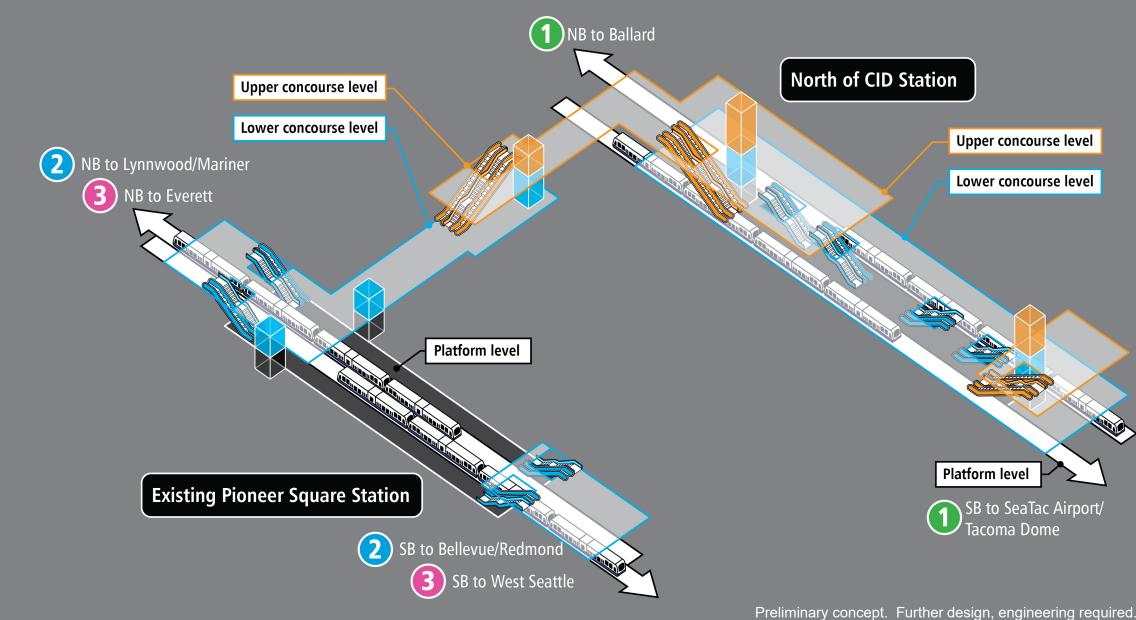


Passenger experience



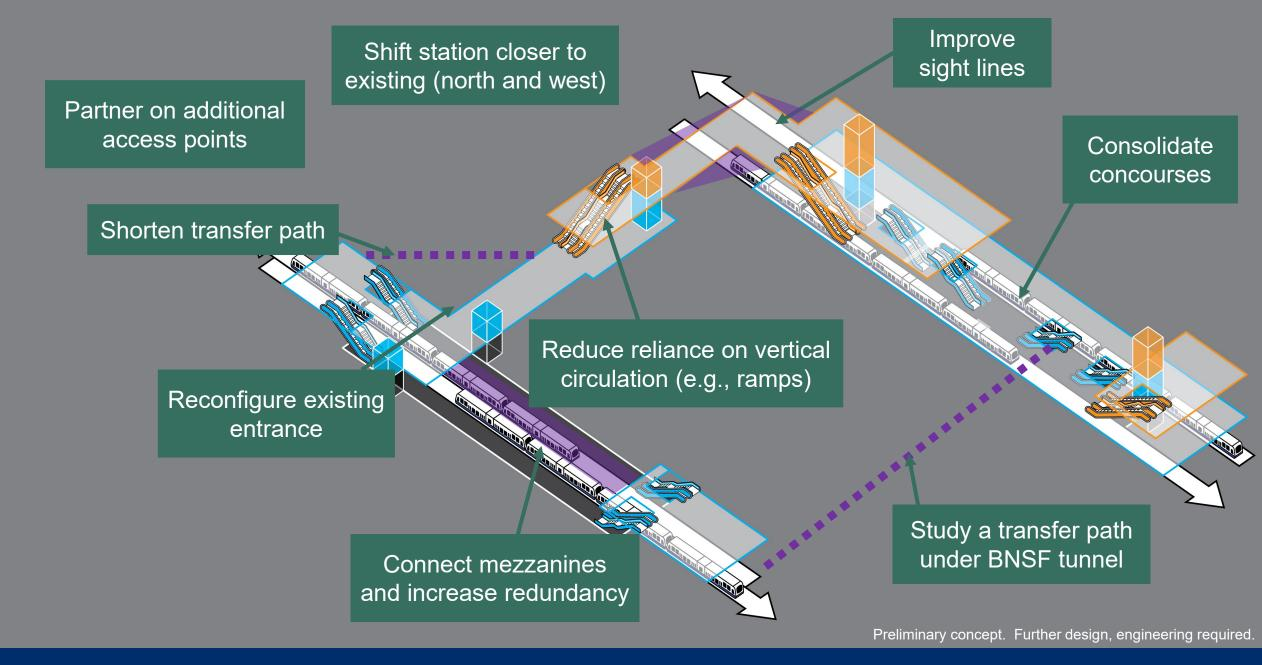
²⁰ CID transfer comparison





²¹ North of CID station transfer





²² North of CID station PX opportunities



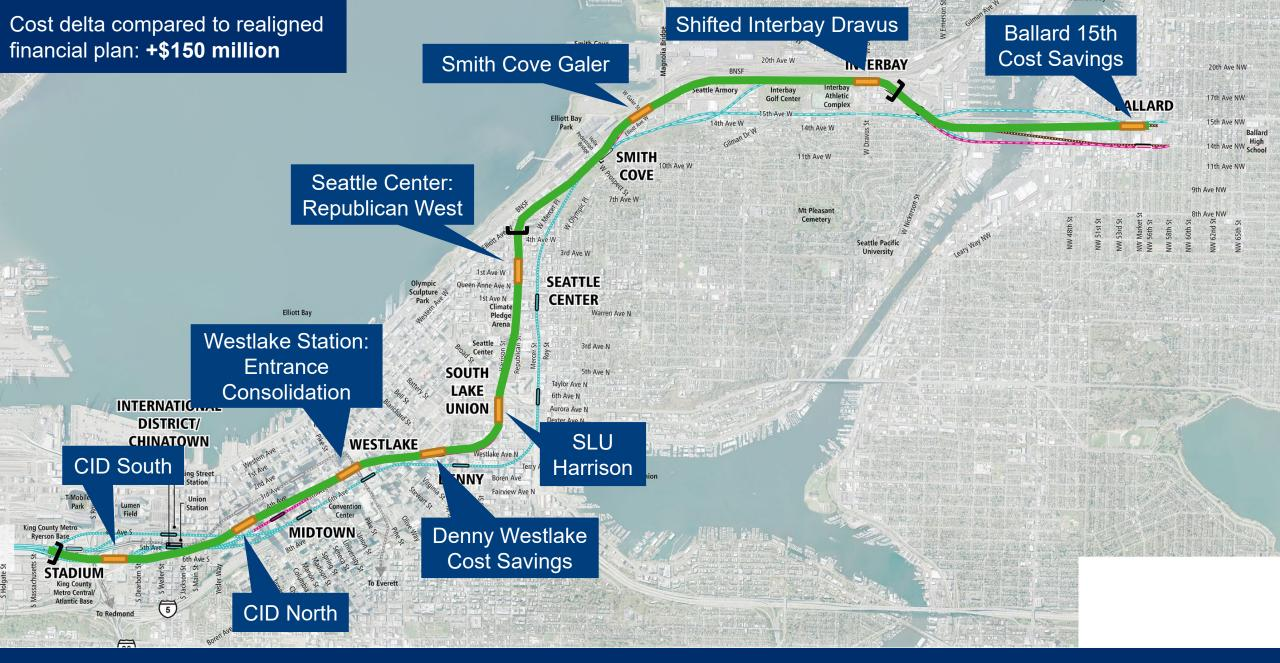
	Midtown + 4th Avenue Shallow/ 4th Avenue Shallower	North of CID Only	Midtown + South of CID	North of CID + South of CID
Walk time to nearest 1-Line station*:			0-5 mir	n 6-10 min <mark>11+ min</mark>
Hing Hay Park	2 min	8 min	5 min	5 min
Little Saigon	13 min	18 min	15 min	15 min
Yesler Terrace	14 min	9 min	16 min	9 min
Occidental Square	7 min	5 min	10 min	5 min
Lumen Field	4 min	10 min	7 min	7 min
T-Mobile Park	13 min	19 min	8 min	8 min
Central Library	1 min	5 min	1 min	5 min
Seattle City Hall	3 min	1 min	3 min	1 min
Harborview	13 min	8 min	13 min	8 min
Virginia Mason	10 min	13 min	10 min	13 min
Frye Art Museum	10 min	10 min	10 min	10 min
Sounder Station	1 min	4 min	6 min	4 min
Amtrak Station	3 min	7 min	7 min	7 min
Colman Dock	9 min	8 min	9 min	8 min

²³ Local access

*Walk times are approximate based on an example walking route and do not account for all passengers' preferences



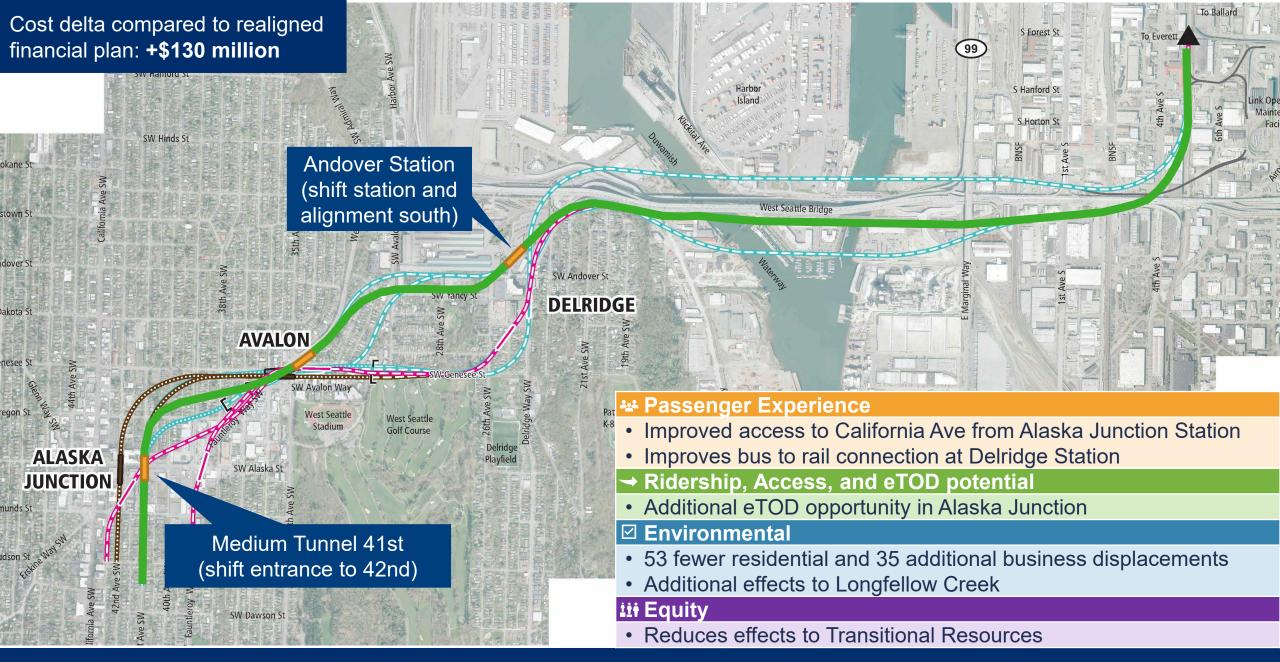
Example Modified Preferred Alternative



²⁵ Example modified preferred alternative



West Seattle Link Extension end-to-end scenario



²⁷ **Preferred alternative refinements**

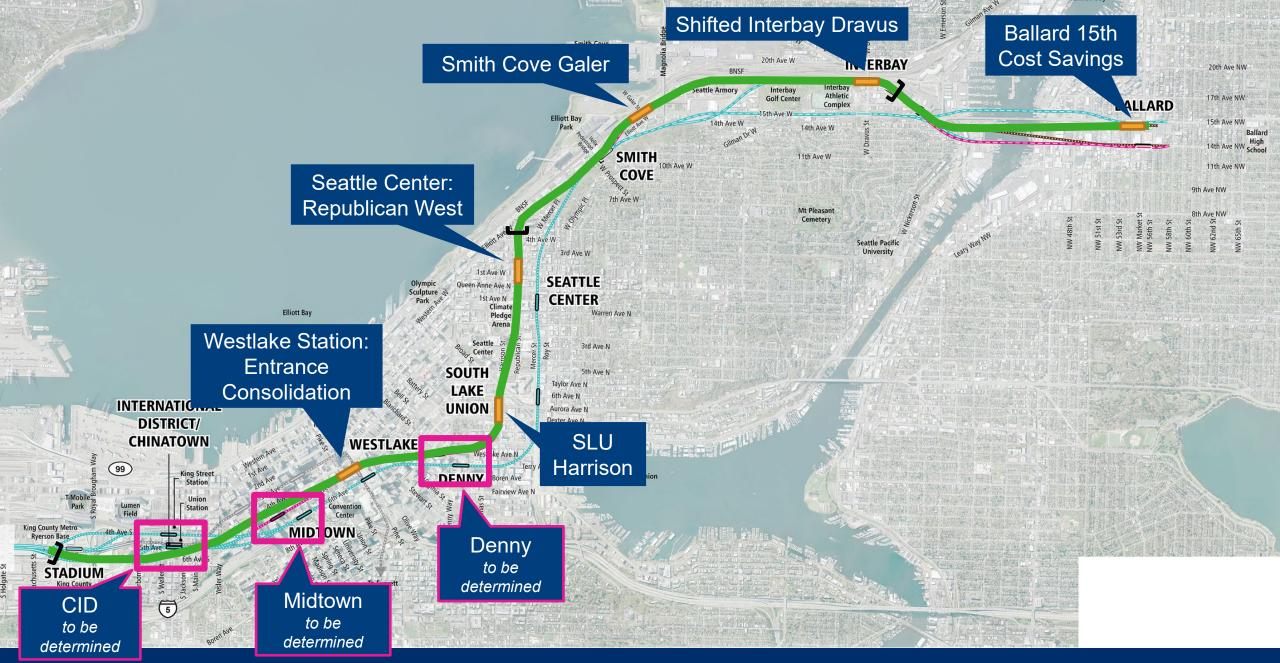




Example modified preferred alternative funding assumption per M2022-57

- Ballard example modified preferred alternative (\$150 million) + West Seattle preferred alternative refinements (\$130 million) = +\$280 million
- All CID options would benefit from Union Station activation / Jackson Hub improvements which would *require additional funding and partnerships*
- Through coordination with the City of Seattle Mayor's office and King County Executive's office, there is *up to \$400 million in potential funding* through various sources including publiclyowned property, value capture from increased development, and in-kind contributions. Have received Letters of Intent.
- City and County to work with Sound Transit to further analyze costs and funding sources over the next year and develop a *funding agreement* in advance of Board action to select a project to be built

System Expansion Committee recommendation



³¹ SEC recommendation







soundtransit.org
f J O